

~ 6

## **PSCDCL had started**

infrastructure development

of Baner Street (Non-Metro

and Metro Section) from

Radha Chowk to University

Circle approximately 7.5 Km.

As per original plan from Radha Chowk to Ganraj Chowk (Non-Metro Section). Length 1.40 Kms. Row. **Work in progress. 90% completed** 

1

2

3

Δ

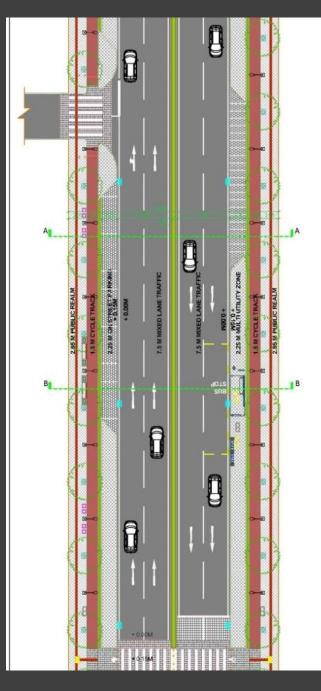
\_\_ASTP

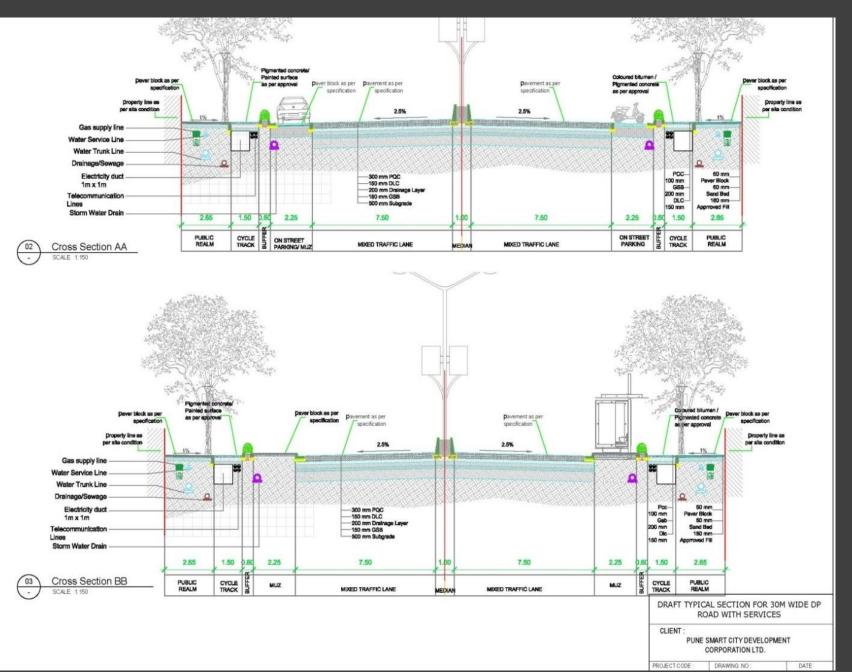
As per original plan from Ganraj Chowk to Someshwar chowk. (Metro Section). Length 3.6 Kms. Row. **100% completed** 

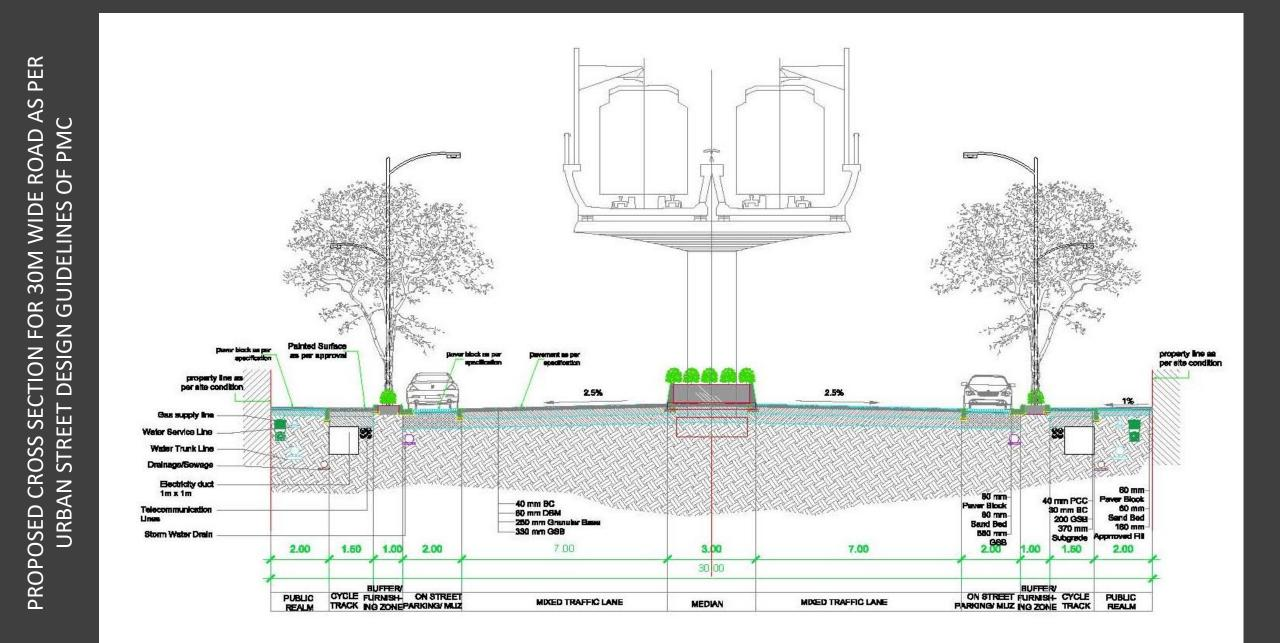
As per original plan from Someshwar chowk to University Circle (Metro Section). Length 2.5 Kms. Row. **metro alignment. (deleted from scope of work)** 

Out of savings works in progress in adjoining lanes as per the approval of Hon. Municipal Commissioner PMC dated 22/02/2021.Length 3.10 Kms (Approx.) **100% work completed.** 


## $\bigcirc$ 22 Ц 11 ш Δ S 4 ROAD $\bigcirc$ ш **OM WID** $\cup$ PZ Ш 0 $\widetilde{\mathsf{m}}$ $\mathbf{S}$ Ц ĽЦ FO Ζ CTION ш $\Box$ G ш Ζ $\overline{\mathcal{S}}$ SIG ROSS Ш $\square$ $\overline{\mathbf{O}}$ $\Box$ ĹЦ ш ш POSI С Ś ROI AN م മ് ĸ $\supset$

















**FIELD TESTS** 















Baner Street (Internal Road) - Yogi Park

## Baner Street (Internal Road) - Shivneri Park







Baner Street (Internal Road) - Ram Indu Park

Baner Street (Internal Road) Green Thumb